

2016 Census of Population – Immigration, ethnocultural diversity and Housing

www.statcan.gc.ca



Telling Canada's story in numbers

Kirstin Elliott Consulting Analyst

November 9, 2017







Overview

- Review of 2016 Census releases
- Geography
- Immigration and ethnocultural diversity concepts
- Housing concepts
- 2016 Census products
- Reference materials





2016 Census releases

Release Date	Release Topic
February 8, 2017	•Population and dwelling counts
May 3, 2017	•Age and sex •Type of dwelling
May 10, 2017	•Census of Agriculture
August 2, 2017	Families, households and marital statusLanguage
September 13, 2017	•Income
October 25, 2017	 Immigration and ethnocultural diversity Housing Aboriginal peoples
November 29, 2017	•Education •Labour •Journey to work •Language of work •Mobility and migration





Geography

Province or Territory	Federal electoral district (FED)
Census metropolitan area (CMA)	Economic region (ER)
Census agglomeration (CA	Forward sortation area (FSA) ©
Census division (CD)	Designated place (DPL)
Census subdivision (CSD)	Aggregate dissemination area (ADA) (new!)
Census tract (CT)	Dissemination area (DA)

2016 Census - Geography http://www12.statcan.gc.ca/census-recensement/2016/geo/index-eng.cfm

2016 Census – Dictionary

http://www12.statcan.gc.ca/census-recensement/2016/ref/dict/index-eng.cfm





Immigration and ethnocultural diversity

- Population universe
- Immigration and citizenship
- Place of birth
- Ethnic origin (ancestry)
- Visible minority
- Language





Population Universe

- For the 2016 Census, the data on immigration and ethnocultural diversity are available for the population living in private households.
- The population living in private households **includes**:
 - Canadian citizens,
 - landed immigrants (or permanent residents) and
 - the non-permanent residents having a usual place of residence in Canada.
- The population living in private households **excludes**:
 - persons living outside Canada;
 - persons living in collective dwellings;
 - foreign residents.





- Immigration status
- Year, period and age at immigration
- Admission category and applicant type (new)
- Citizenship





• Immigration status:

refers to whether the person is a non-immigrant, an immigrant or a non-permanent resident in Canada.

 Year, period and age at immigration: The census compiles information on the year of immigration, but does not compile any on the year of arrival.



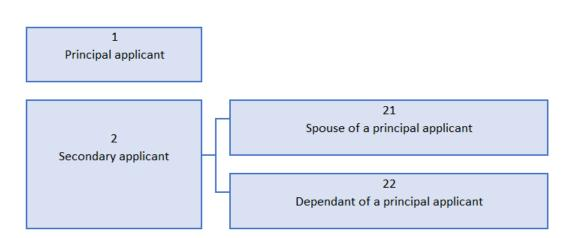


- Admission category and applicant type (new)
- Two main Applicant Types:
 - Principal Applicant
 - Secondary Applicant
- Four main admission category components:
 - Economic Immigrant
 - Immigrant sponsored by family
 - Refugee
 - Other immigrant





Applicant type







- Economic immigrant includes immigrants who have been selected for their ability to contribute to Canada's economy through their ability to meet labour market needs, to own and manage or to build a business, to make a substantial investment, to create their own employment or to meet specific provincial or territorial labour market needs.
- **Immigrant sponsored by family** includes immigrants who were sponsored by a Canadian citizen or permanent resident and were granted permanent resident status on the basis of their relationship either as the spouse, partner, parent, grandparent, child or other relative of this sponsor. The terms "family class" or "family reunification" are sometimes used to refer to this category.



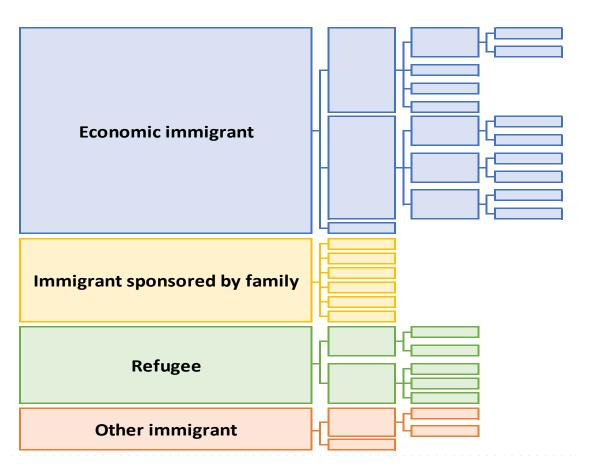


- **Refugee** includes immigrants who were granted permanent resident status on the basis of a well-founded fear of returning to their home country.
- Other immigrant includes immigrants who were granted permanent resident status under a program that does not fall in the economic immigrants, the immigrants sponsored by family or the refugee categories.





Admission category

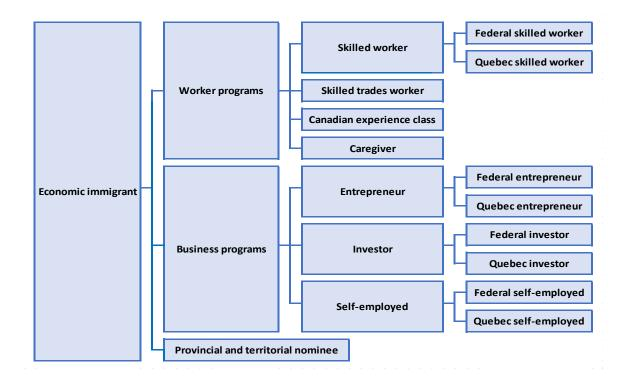


08/11/2017





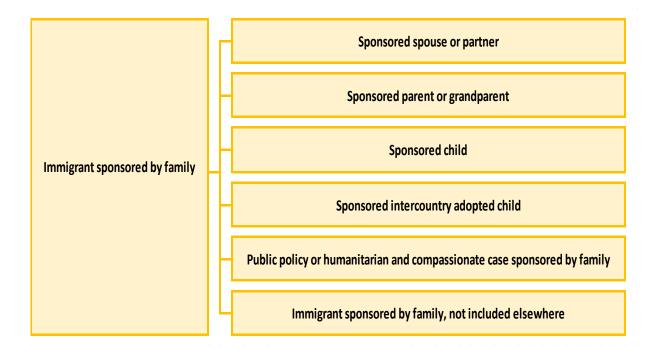
Admission category – Economic Immigrant







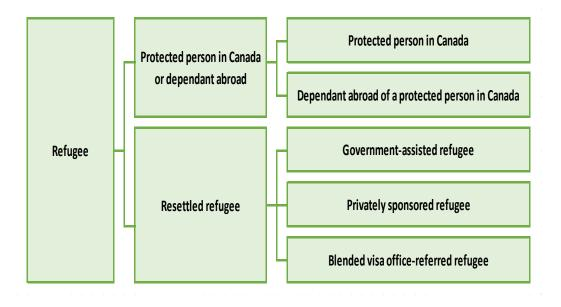
Admission category – Immigrant sponsored







Immigration and citizenship Admission category – Refugee







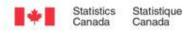
Admission category – Other immigrant







- **Citizenship** refers to the country of citizenship of a person. A person may have more than one citizenship. A person may be stateless, that is, they may have no citizenship. Citizenship can be by birth or naturalization.
- **Naturalization** refers to the process by which an immigrant is granted citizenship in Canada under the Citizenship Act.
- The 2016 Census allows us to compare information on:
 - the number of Canadian citizens by birth;
 - the number of immigrants having received Canadian citizenship by naturalization;
 - the number of persons having multiple citizenship;
 - the number of persons by citizenship country;
 - the number of stateless persons.





Ethnocultural diversity

Place of birth

- Place of birth of the person
- Place of birth of father
- Place of birth of mother

Generation Status

- First generation
- Second generation (one or both parents born outside Canada)
- Third generation or more





Ethnocultural diversity

- Ethnic origin (ancestry) refers to the ethnic or cultural origins of the person's ancestors. An ancestor is usually more distant than a grandparent
- Visible minority refers to whether a person belongs to a visible minority group as defined by the Employment Equity Act and, if so, the visible minority group to which the person belongs.





Housing

- Dwelling characteristics
- Household characteristics related to shelter costs
- Other household characteristics





Housing – Dwelling characteristics

- Refers to the physical attributes of the living quarters occupied by the household.
- The following information was collected for the 2016 Census of Population:
 - Number of rooms
 - Number of bedrooms
 - Period of construction
 - Dwelling condition
 - Condominium status
 - Value (owner estimated) of dwelling





Housing – Household characteristics related to shelter costs

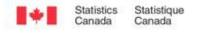
- Shelter costs refer to the average total of expenses related to the dwelling paid by households
 - Rented dwelling Subsidized housing
 - Owned dwelling Presence of mortgage payments





Housing – Other household characteristics

- Refers to characteristics of the person or group of persons occupying the private dwelling.
- Household characteristics collected by the Census of Population that are commonly used in housing analysis include:
 - Tenure
 - Household size
 - Household total income
 - Household type





Housing – Household key indicators

- Housing adequacy The housing adequacy indicator is derived from the dwelling condition variable. Dwellings in need of major repairs are considered an indicator of inadequate housing by housing organizations, including the Canada Mortgage and Housing Corporation (CMHC). Adequate housing does not require any major repairs, as reported by residents.
- Housing suitability The housing suitability of a dwelling is based on the National Occupancy Standard (NOS) developed by the Canada Mortgage and Housing Corporation (CMHC).
- Housing affordability The shelter-cost-to-income ratio, a measure of housing affordability, refers to the proportion of average household total income that is spent on shelter costs.











Census Program

Statistics Statistics Canada					
Information for	Browse by subject	Browse by key resource	About StatCan	Canada ca	
ome + Census Program		Stande Synky (CSCare)		Sumar	

Census Program

The Census Program provides a statistical portrait of the country every five years. The 2016 Census Program includes the Census of Population and the Census of Agriculture. For upcoming release dates, refer to the 2016 Census Program release schedule.



Place name	:	
	16 Census Profile 2016 Census data, analysis an	d maps
, M I.	Census of Agriculture	0
The County of	Census Datasets	0





Census Program

Key indicators: Canada

.0	anasta N.L. P.E.L. N.S. N.B. Que, Ont.	Man. Sask. Alla. B.C. Y.I. N.W.I.	bid.
Aboriginal population, 2016	2006 to 2016 Abonginal population change (%)	Average age of the Aboriginal population	Immigrants (%)
1,673,785	42.5	32.1	21.9
cond generation population (%)	Visible minority population (%)	Homeownership rate (%)	% of households spending 30% or more of income on shelter costs (shelter-cost-to-income-ratio)
17.7	22.3	67.8	24.1

Topics

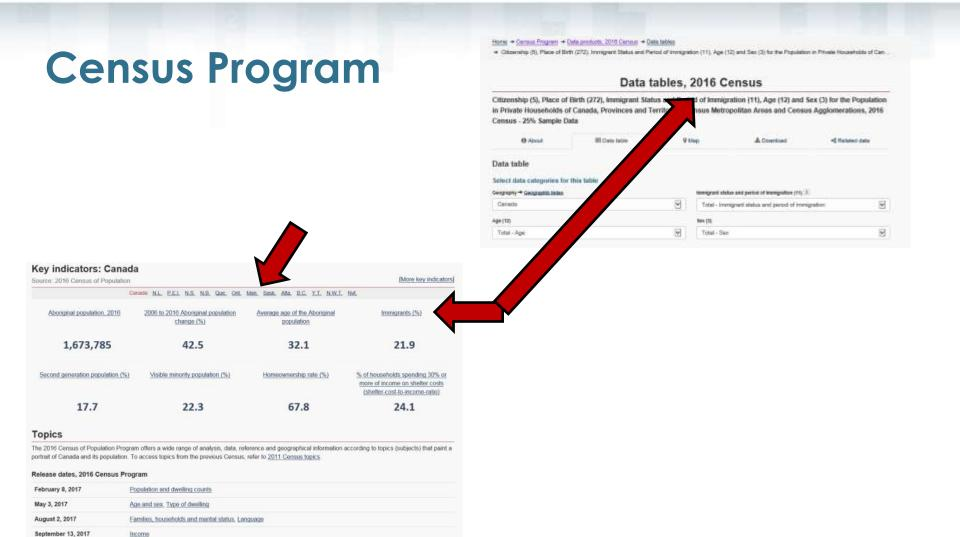
The 2016 Census of Population Program offers a wide range of analysis, data, reference and geographical information according to topics (subjects) that paint a portrait of Canada and its population. To access topics from the previous Census, refer to 2011 Census topics.

Release dates, 2016 Census Program February 8, 2017 Opulation and dwelling counts May 3, 2017 Age and sex, Type of dwelling Image: Counts August 2, 2017 Eamilies, households and marital status, Language Image: Counts September 13, 2017 Income Image: Counts October 25, 2017 Image: Counts Image: Counts November 29, 2017 Education, Labour, Journey to work, Language of work, Mobility and migration

08/11/2017



Canada



October 25, 2017

November 29, 2017

Income

Immigration and ethnocultural diversity. Housing, Aboriginal peoples Education, Labour, Journey to work, Language of work, Mobility and migration





Census Program

Key indicators: Canada

	Canada N.L. P.E.L. N.S. N.B. Que, Obt.	Man. Sask. Alla. E.C. Y.I. N.W.I.	NM.
Aboriginal population, 2016	2006 to 2016 Aboriginal population change (%)	Average age of the Aboriginal population	Immigrants (%)
1,673,785	42.5	32,1	21.9
econd generation population (%)	Visible minority population (%)	Homeownership rate (%)	% of households spending 30% or more of income on shelter costs (shelter-cost-to-income-ratio)
17.7	22.3	67.8	24.1

Topics

The 2016 Census of Population Program offers a wide range of analysis, data, reference and geographical information according to topics (subjects) that paint a portrait of Canada and its population. To access topics from the previous Census, refer to 2011 Census topics.

Release dates, 2016 Census Program February 8, 2017 Population and dwelling counts May 3, 2017 Age and sex, Type of dwelling August 2, 2017 Families, households and maintal status, Language September 13, 2017 Income October 25, 2017 Immigration and athinocultural diversity, Housing, Aborginal peoples November 29, 2017 Education, Labour, Journey to work, Language of work, Mobility and migration

08/11/2017





2016 Census Immigration, Ethnocultural diversity

Home → Census Program → Topics, 2016 Census → 2016 Census topic: Immigration and ethnocultural diversity

2016 Census topic: Immigration and ethnocultu	indi uiversity
Release date: Optober 25, 2017	
The 2016 Census of Population Program offers a wide range of analysis, data, reference and geographical information according to topics (subjects) that paint a portrait of Canada and its population.	Key indicators
Data products Census Profile, 2016 Census Immigration and Ethnocultural Diversity Highlight Tables, 2016 Census Focus on Geography Series, 2016 Census Data tables, 2016 Census – Immigration and ethnocultural diversity In Analytical products	Canada Submit Immigrants (%) 21.9 Source: 2016 Census of Population More key indicators
<u>The Daily</u> as reported on October 25, 2017	
Census in Brief Children with an immigrant background: Bridging cultures Ethnic and cultural origins of Canadians: Portrait of a rich heritage Linguistic integration of immigrants and official language populations in Canada	More census topics Refer to the 2010 Census Program release <u>schedule</u> for availability of the following topics.
Infographic Immigrant population in Canada, 2016 Census of Population Gateways to Immigration in Canada, 2016 Census of Population Video 2016 Census: Welcome to Canada: 150 years of immigration	Aboriginal peoples Age and sex Education Families, households and marital status Housing
Reference material	Income Journey to work
2016 Census Dictionary: Immigration and ethnocultural diversity Visible Minority and Population Group Reference Guide, Census of Population, 2016	 Labour Language, Language of work Mobility and migration
 Place of Birth, Generation Status, Citizenship and Immigration Reference Guide, Census of Population, 2016 	Population and dwelling counts Type of dwelling
Ethnic Origin Reference Guide, Census of Population, 2016	
 Release and Concepts Overview, 2018 Census of Population: Immigration and ethnocultural diversity 	

- Guide to the Census of Population, 2016

Geography

GeoSearch

31





Data products

- Census Profile, 2016 Census
- Immigration and Ethnocultural Diversity Highlight Tables, 2016 Census
- Focus on Geography Series, 2016 Census
- Data tables, 2016 Census Immigration and ethnocultural diversity
- Data visualisation: Immigrant population by selected places of birth, admission category and period of immigration, Canada, provinces and territories, census metropolitan areas and areas outside of census metropolitan areas, 2016 Census





Data products

- Census Profile, 2016 Census
- Immigration and Ethnocultural Diversity Highlight Tables, 2016 Census
- Focus on Geography Series, 2016 Census
- <u>Data tables</u>, 2016 Census Immigration and ethnocultural diversity
- Data visualisation: Immigrant population by selected places of birth, admission category and period of immigration, Canada, provinces and territories, census metropolitan areas and areas outside of census metropolitan areas, 2016 Census





Census Profile, 2016 Census

Release date: February 8, 2017 Updated on: October 25, 2017

This profile presents information from the 2016 Census of Population for various levels of geography, including provinces and territories, census metropolitan areas, communities and census tracts. Using the search or browse options below, users can search for an area of interest by typing its place name, postal code or geographic code or by browsing a list. Data will be available according to the <u>2016 Census Program release schedule</u>.

Catalogue no. 98-316-X2016001
About the data
Download Census Profile data

SEARCH
▼ Place name
Place name 2:
edm
\odot begins with \bigcirc contains
Q Search

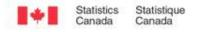
BROWSE

View data for Canada

Browse geographies by province or territory:

- · Newfoundland and Labrador
- Prince Edward Island
- Nova Scotia
- <u>New Brunswick</u>

- Saskatchewan
- <u>Alberta</u>
- British Columbia
- Yukon





Census Profile, 2016 Census - Search results

The search for "edm" returned the following results grouped by geographic level.

	Expand all Collapse all
	 Census subdivisions (municipalities)
- 7	Edmonton (City), Alberta [map] Edmundston (City), New Brunswick [map]
	▼ Census metropolitan areas / Census agglomerations
	Edmonton (CMA), Alberta [map] Edmundston (CA), New Brunswick [map]
	 Federal electoral districts (2013 representation order)
	Edmonton Centre, Alberta [map] Edmonton Griesbach, Alberta [map] Edmonton Manning, Alberta [map] Edmonton Mill Woods, Alberta [map] Edmonton Riverbend, Alberta [map] Edmonton Strathoons, Alberta [map] Edmonton West, Alberta [map] Edmonton-Wetaskiwin, Alberta [map]
	Population centres
	Edmonton, Alberta [map] Edmundston, New Brunswick [map]
	▼ Economic regions
	Edmonton, Alberta [map] EdmundstonWoodstock, New Brunswick [map]
	▼ Other place names





Census Profile, 2016 Census

Edmonton, City [Census subdivision], Alberta and Division No. 11, Census division [Census division], Alberta

Select a view: All data Aboriginal peoples	Submit			ownload Hiera	rchies Rel	ated data +
Ethnic origin Families, households and marital status Housing Immigration and citizenship Income Language Population Visible minority		Edmonton, C Alberta nsus subdivis Data quality Ma Change geograph	sion]	[Cens	n No. 11, <u>CE</u> Alberta sus division quality Map ge geography	1
Characteristic	Tota	l Male	Female	Total	Male	Female
Population and dwellings						
Population, 2016	932,546			1,386,050		
Population, 2011	812,20			1,203,115		
opulation percentage change, 2011 to 2016				13.5		
Total private dwellings	387,950			557,547		
Private dwellings occupied by usual residents 3				518,951		
Population density per square kilometre	1,360.9			86.5		
Land area in square kilometres	685.2	5		15,783,77		





Census Profile, 2016 Census

Edmonton, City [Census subdivision], Alberta and Division No. 11, Census division [Census division], Alberta

Select a view: Immigration and citizenship Submit			Do	wnload Hiera	rchies Rei	ated data 👻
		lmonton, CY Alberta us subdivisi			n No. 11, <u>C</u> Alberta sus division	
	Dat	a quality Ma	2	Data	quality Map]
	Chi	ange geography	0	Chan	ge geography]
Characteristic	Total	Male	Female	Total	Male	Female
Citizenship						
Total - Citizenship for the population in private households - 25% sample data	913,585	457,210	456,370	1,340,930	671,765	669,165
Canadian citizens 42	793,725	397,565	396,165	1,204,920	604,430	600,485
Canadian citizens aged under 18	173,215	88,605	84,610	275,450	141,115	134,335
Canadian citizens aged 18 and over	620,515	308,960	311,555	929,465	463,315	466,155
Not Canadian citizens 💷	119,860	59,645	60,215	136,010	67,335	68,680
Immigrant status and period of immigration						
Total - Immigrant status and period of immigration for the population in private households - 25% sample data	913,585	457,210	456,370	1,340,925	671,760	669,165
Non-immigrants 些	613,865	309,585	304,280	1,000,485	504,480	496,030
Immigrants 🖆	274,380	134,350	140,005	311,695	152,320	159,375
Before 1981	48,220	24,090	24,135	62,200	31,070	31,130
1981 to 1990	30,460	15,010	15,455	34,225	16,735	17,490





Note(s):

<u>46</u>

41 'Citizenship' refers to the country where the person has citizenship. A person may have more than one citizenship. A person may be stateless, that is, they may have no citizenship. Citizenship can be by birth or naturalization.

For more information on citizenship variables, including information on their classifications, the questions from which they are derived, data quality and their comparability with other sources of data, please refer to the <u>Place of Birth, Generation Status, Citizenship and Immigration Reference Guide</u>, Census of Population, 2016.

- 42 'Canadian citizens' includes persons who are citizens of Canada only and persons who are citizens of Canada and at least one other country.
- 43 Not Canadian citizens' includes persons who are not citizens of Canada. They may be citizens of one or more other countries. Persons who are stateless are included in this category.
- 44 Immigrant status refers to whether the person is a non-immigrant, an immigrant or a non-permanent resident.

Period of immigration refers to the period in which the immigrant first obtained landed immigrant or permanent resident status.

For more information on immigration variables, including information on their classifications, the questions from which they are derived, data quality and their comparability with other sources of data, please refer to the <u>Place of Birth, Generation Status, Citizenship and Immigration Reference Guide,</u> <u>Census of Population, 2016</u>.

45 'Non-immigrants' includes persons who are Canadian citizens by birth.

'Immigrants' includes persons who are, or who have ever been, landed immigrants or permanent residents. Such persons have been granted the right to live in Canada permanently by immigration authorities. Immigrants who have obtained Canadian citizenship by naturalization are included in this category. In the 2018 Census of Population, 'Immigrants' includes immigrants who landed in Canada on or prior to May 10, 2018.

47 Includes immigrants who landed in Canada on or prior to May 10, 2016.

48 'Non-permanent residents' includes persons from another country who have a work or study permit or who are refugee claimants, and their family members sharing the same permit and living in Canada with them.





Data products

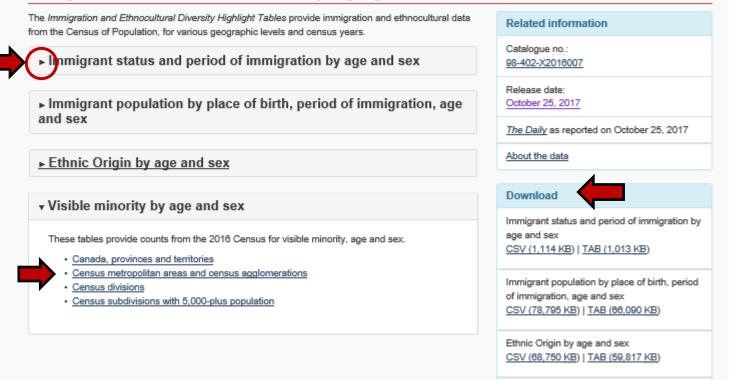
- Census Profile, 2016 Census
- Immigration and Ethnocultural Diversity Highlight Tables, 2016 Census
- Focus on Geography Series, 2016 Census
- <u>Data tables</u>, 2016 Census Immigration and ethnocultural diversity
- Data visualisation: Immigrant population by selected places of birth, admission category and period of immigration, Canada, provinces and territories, census metropolitan areas and areas outside of census metropolitan areas, 2016 Census





Home → Census Program → Data Products, 2016 → Highlight Tables → Immigration and Ethnocultural Diversity

Immigration and Ethnocultural Diversity Highlight Tables, 2016 Census



Visible minority by age and sex <u>CSV (3,716 KB)</u> | <u>TAB (3,568 KB</u>)





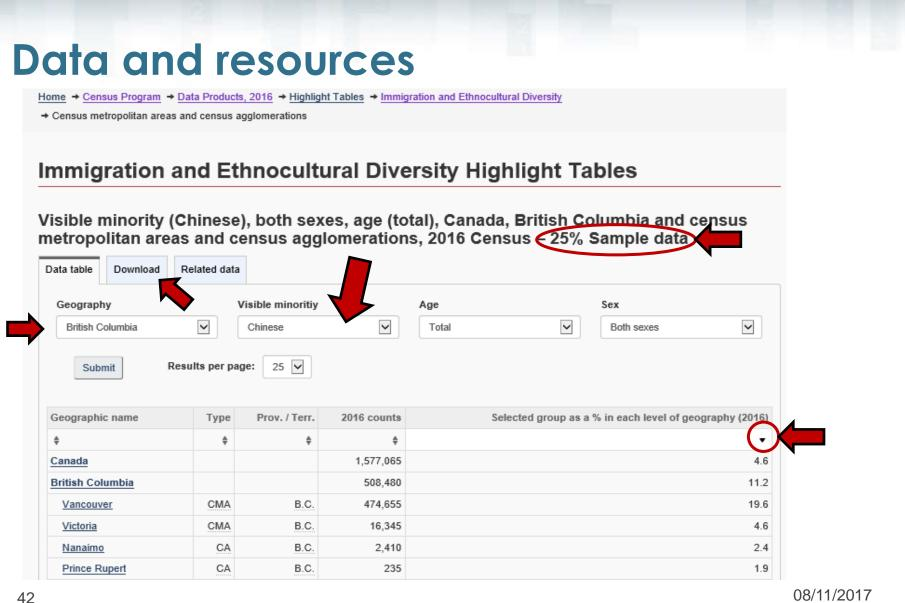
*	Statistics Canada	Statistiq Canada	lue			Search website
Inform	ation for 🗸		Browse by subject	Browse by key resource	At	oout StatCan
Home → Census Program → Data Products, 2016 → Highlight Tables → Immigration and Ethnocultural Diversity → Province or territory						

Province or territory

- · Newfoundland and Labrador
- Prince Edward Island
- Nova Scotia
- New Brunswick
- <u>Quebec</u>
- Ontario
- Manitoba
- Saskatchewan
- Alberta
- British Columbia
- Yukon
- Northwest Territories
- Nunavut











Data products

- Census Profile, 2016 Census
- Immigration and Ethnocultural Diversity Highlight Tables, 2016 Census
- Focus on Geography Series, 2016 Census
- <u>Data tables</u>, 2016 Census Immigration and ethnocultural diversity
- Data visualisation: Immigrant population by selected places of birth, admission category and period of immigration, Canada, provinces and territories, census metropolitan areas and areas outside of census metropolitan areas, 2016 Census





Related information

Catalogue no .:

Data and resources

Home → Census Program → Data products → Focus on Geography Series

Focus on Geography Series, 2016 Census

Focusing on a selected geographic area, this product presents data highlights for each of the major releases of the 2016 Census. These data highlights are presented through text, tables and figures. A map image of the geographic area is also included in the product.

Search for a geography	<u>98-404-X2016001</u>			
Place name Q	Release date: February 8, 2017			
	Updated on: October 25, 2017			
Browse from a list of available geographies	The Daily as reported on October 25, 2017			
Canada	About the data			
Provinces and territories				
	Related products			
Census metropolitan areas and census agglomerations	Census Profile			
Census divisions	Highlight tables			
Canadian municipalities (census subdivisions)				





Home → Census Program → Data products, 2016 Census → Focus on Geography Series → Select a geography

Focus on Geography Series, 2016 Census

Census divisions (CDs) grouped by provinces and territories

- Newfoundland and Labrador
- Prince Edward Island
- Nova Scotia
- New Brunswick
- Quebec
 - Abitibi, MRC
 - Abitibi-Ouest, MRC
 - Acton, MRC
 - Antoine-Labelle, MRC
 - Argenteuil, MRC
 - Arthabaska, MRC
 - Avignon, MRC
 - Beauce-Sartigan, MRC
 - Beauharnois-Salaberry, MRC
 - Bellechasse, MRC
 - Bonaventure, MRC
 - Brome-Missisquoi, MRC
 - Bécancour, MRC
 - Charlevoix, MRC
 - Charlevoix-Est, MRC

- · Le Saguenay-et-son-Fjord, CDR
- · Le Val-Saint-François, MRC
- · Les Appalaches, MRC
- · Les Basques, MRC
- Les Collines-de-l'Outaouais, MRC
- Les Etchemins, MRC
- Les Jardins-de-Napierville, MRC
- Les Laurentides, MRC
- Les Maskoutains, MRC
- Les Moulins, MRC
- Les Pays-d'en-Haut, MRC
- Les Sources, MRC
- Les Îles-de-la-Madeleine, TÉ
- Longueuil, TÉ
- Lotbinière, MRC



Canada

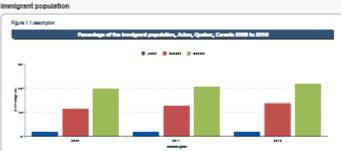
Data and resources

Here + Census Program + Cana produce, 2016 Census + Faces on Geography Genes + Census Shidon of Japon, MRC Focus on Geography Serlies, 2016 Census

Intelligention and advance/outral diversity V



Immigrant population by selected demographic, mig	gradion an
	ALIE
	Numb
agulation in private households	22
ige-groups	22
Less than 15 years	
15 to 36 years	1
25 to 64 years	16
65 years and older	1
Vedanage	51
Idmission categories for immigrants admitted since 1990	
Economic Invelgrante	
Principal applicants	
Secondary applicants.	
invrigrants appreciate by family	
Rafugaes	
Region of birth	22
Jonericas	7
Europe	17
.thes	
Jala	2
Oceania	



Population by Immigrant status and period of Immigration, Acton and Osebec, 3016

10 3.6

0 00

		Acton			Ouebec.		
Immigrant status and period of Immigration	number	% of the total population	'S of the inmigrant population		% of the total population	% of the intellige population	
Tassi population in private householdis	15,200	100.0	-	7,995,450	100.0		
Non-immigrants	14,925	99.2		8,768,085	45.2		
Invigrana	290	1.8	100.0	1,091,905	13.7	100.	
Period of Invelopedor: Selore 2001	200	13	71.4	\$53,425	7.0	80.	
Period of Invelopedore 2001 to 2005	٥	-	0.0	140,170	14	12	
Period of Invelopedice: 2009 to 2010	35	0.0	+2.5	190,110	2.3	19.	
Period of Invelopedore 2011 to 2019	43	0.5	14.9	215,170	27	19.1	
Non-germanent residents	٥	-		86,090	1.1		

0.0

.

0 0.0

Top places of birth of immigrants and recent immigrants, Acton, 2010

C

		3046			
Place of birth	Nambe	r Parcant	Rank		
ininigrant population	20	0 108.0	-		
Switzenand	8	6 23.0	1		
Belgium	9	17.9	5		
Faras	4	0 14.9	5		
United States	2	5 49	6		
Recent Immigrantic (2011 to 2016)	4	0 108.0			
Belgium	1	\$ 97.5	1		

8.5

50

۵

Immigrant population and recent limmigramix by non-official language spaken most often at home, - Acton, 2016								
30%5								
Nanber	Parcent	Rank						
200	108.0							
40	108.0	-						
	Nanber	3016 Number Percent 200 108.0						





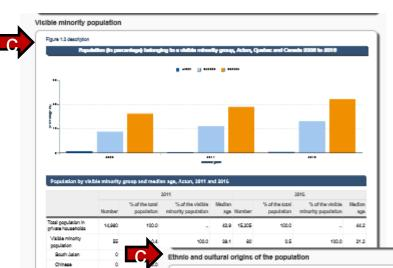
Here + Census Program + Census produces, 2016 Census + Factor on Geography Genes + Census division of Japon, MRC Focuse on Geography Serlies, 2016 Census





Generation status

		3011			2016	
Generation status	Number	Parcant	Median age	Number	Percent	Hedan age
Total population in private households	14,890	100.0	62.9	15,225	100.0	46.3
Finz generation (born stroad)	275	1.0	\$1.9	290	1.8	49.5
Second generation (born in Canada with at least one geners born abroad)	320	2.1	18.6	390	2.5	41.4
Born in Canada with both garants born abroad	45	0.9	30.9	90	0.3	50.5
Born in Canada with one gatest born in Canada and the other born abroad	270	1.0	16.4	300	2.0	41.3
Third generation or more (born in Canada with both parents born in Canada)	16,605	86.1	42.9	14,970	35.8	42.5



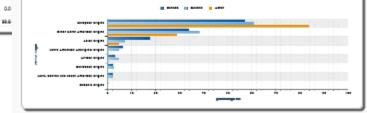
Black Filgino Latin American Arab Southeast Asian West Jalan

Korean Japanese Vialble minority; n.Le. Nahtiple nialble

minorities Not a visible minority

14,925

	Action			Quebec.			Canada		
Dinnic origin	Number of responses	- %	Rank	Number of responses	- %	Rank	Number of responses	-16	Ran
Canadian	12,910	81.0	1	4,667,960	59.9	1	11,135,970	32.9	
French	3,680	22.9	2	1,870,545	29.5	2	4,670,585	13.9	
Hah	790	49	3	665,215	5.9	3	4,827,000	12.4	







Data products

- Census Profile, 2016 Census
- Immigration and Ethnocultural Diversity Highlight Tables, 2016 Census
- Focus on Geography Series, 2016 Census
- Data tables, 2016 Census Immigration and ethnocultural diversity
- Data visualisation: Immigrant population by selected places of birth, admission category and period of immigration, Canada, provinces and territories, census metropolitan areas and areas outside of census metropolitan areas, 2016 Census





Home → Census Program → Data products, 2016 Census → Data tables

Data tables, 2016 Census

Immigration and ethnocultural diversity

result(s) found, grouped by product name

Ungroup related products

1 - Admission Category and Applicant Type (46), Period of Immigration (7), Age (12) and Sex (3) for the Immigrant Population Who Landed Between 1980 and 2016, in Private Households

Catalogue number	Geography	Formats
98-400-X2016201	Canada, Provinces and Territories	HTML B20/20

2 - Admission Category and Applicant Type (7), Period of Immigration (7), Place of Birth (272), Age (12) and Sex (3) for the Immigrant Population Who Landed Between 1980 and 2016, in Private Households

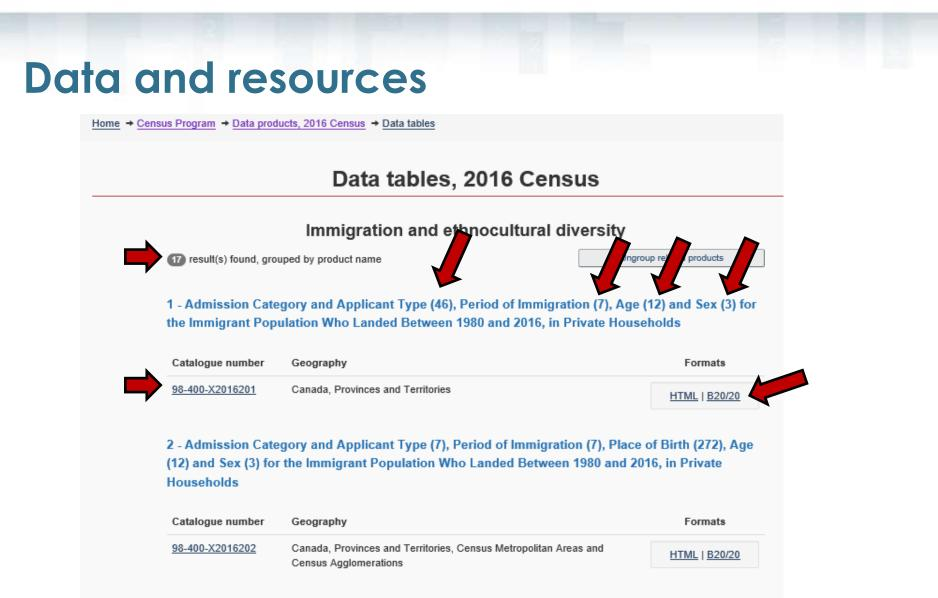
Catalogue number	Geography	Formats
<u>98-400-X2016202</u>	Canada, Provinces and Territories, Census Metropolitan Areas and Census Agglomerations	HTML B20/20

3 - Citizenship (5), Place of Birth (272), Immigrant Status and Period of Immigration (11), Age (12)

08/11/2017







3 - Citizenship (5), Place of Birth (272), Immigrant Status and Period of Immigration (11), Age (12)

08/11/2017





Ļ

7 - Immigrant Status and Period of Immigration (10), Income Statistics (17), Age (10) and Sex (3) for the Population Aged 15 Years and Over in Private Households

Catalogue number	Geography	Formats
<u>98-400-X2016205</u>	Canada, Provinces and Territories, Census Metropolitan Areas Census Agglomerations	HTML B20/20
8 Immigrant Statu	as and Pariod of Immigration (11) Individual Low income Sta	tus (6) Low incomo

8 - Immigrant Status and Period of Immigration (11), Individual Low-income Status (6), Low-income Indicators (4), Age (6) and Sex (3) for the Population in Private Households

Catalogue number	Geography	Formats
<u>98-400-X2016206</u>	Canada, Provinces and Territories, Census Metropolitan Areas and Census Agglomerations	HTML B20/20

9 - Immigrant Status and Period of Immigration (11), Place of Birth (272), Age (7A) and Sex (3) for the Population in Private Households

Iow

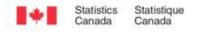




Data tables, 2016 Census

Immigrant Status and Period of Immigration (11), Individual Low-income Status (6), Low-income Indicators (4), Age (6) and Sex (3) for the Population in Private Households of Canada, Provinces and Territories, Census Metropolitan Areas and Census Agglomerations, 2016 Census - 25% Sample Data

8.	Prince Edward Island / Île-du-Prince-Édouard		About	I Data table	♀ Map	📥 Download	Related data
9.	Charlottetown						~
10.	Summerside		Data table				
11.	Nova Scotia / Nouvelle-Écosse						
12.	Halifax		Select data categories for t	this table			
13.	Kentville	╶╧┥╱	Geography - Geographic index		ow-inc	come indicators (4) 1	
14.	Truro		Canada		Low-	-income measure, after tax (LIM-AT)	
15.	New Glasgow						
16.	Cape Breton		Age (6)		Sex (3)		
17.	New Brunswick / Nouveau-Brunswick		Total - Age		Tota	I - Sex	\checkmark
18.	Moncton						
19.	Saint John		Submit				
20.	Fredericton		Cubinit				
21.	Bathurst						
22.	Miramichi				Canada		
23.	Campbellton				Data quality		
				n de la companya de la compa			





Home A Census Program A Data products, 2018 Census A Data tables

+ Immigrant Status and Period of Immigration (11), Individual Low-Income Status (8), Low-Income Indicators (4), Age (8) and Sex (3) for the Population in Ph...

Data tables, 2016 Census

Immigrant Status and Period of Immigration (11), Individual Low-Income Status (8), Low-Income Indicators (4), Age (8) and Sex (3) for the Population in Private Households of Canada, Provinces and Territories, Census Metropolitan Areas and Census Aggiomerations, 2018 Census - 25% Sample Data


O About	III Data table	∲ Mag	9 Mag & Download			4\$ Related data		
ata table								
fect data categories for 8	tro bable.							
regraphy -+ Geographic Index		Law	income indicators (4)					
Halflas			au-income measure, afte	er bas: (LIM-A	TI	v		
-	4							
ge (G)		Sex						
Total - Age		M T	stal - Sec:			¥		
Submit								
	_	Heidex						
		Date qualit						
			<u> </u>					
		Indivi	dual low-income status	100		-		
			and the strength hattak	140				
Immigrant status, and period	Tatel - Individual law-	Low-Income status -	Low-Income status	In law	Not in law	Prevalence of low		
of inimigration (11)	Total - Individual law- Income status [*]	Low-Income status - not applicable			Not in law Income	Prevalence of low Income (%)		
of Immigration (11) Total - Immigrant status and	Income status [*]	not applicable 🕑	Low-Income status - applicable	In law Income	Income	Income (%)		
of Immigration (H1) Total - Immigrant status and period of Immigration II	Income status. 7 397,630	nor applicable 2	Low-Income status - applicable 297,355	In low Income 58,835	Income 338,555	Income (%) 4		
of Immigration (11) Total - Immigrant status and	Income status. * 397,630 352,630	not applicable 🕑	Low-Income status - applicable 297,395 252,400	In low Income 55,535 45,330	1ncome 338,555 307,070	Income (%) [* 143 125		
of Immigration (11) Total - Immigrant status and period of Immigration (2) Non-Immigratia (2)	Income status. 7 397,630	not applicable / 240 225	Low-Income status - applicable 297,395 252,400 37,195	In low Income 58,835	Income 338,555			
of lines (gration (11) Total - immigrant status and period of immigrants (1) Non-immigrants (1) Immigrants (1)	Income status. * 287,630 252,630 37,210	not applicable * 240 225 10	Low-Income status - applicable 297,395 252,400	In low Income 55,535 45,330 8,925	11conse 338,555 307,070 25,275	Income (%) * 143 125 240 103		
of innigration (11) Total - Immigration and period of Immigration (2) Non-Immigration (2) Immigration (2) Before 1981	Income status. 2 397,630 352,630 37,210 10,095	net applicable * 240 225 10 10	Low-Income status - applicable 397,395 352,400 37,195 10,090	In low Income 58,835 45,330 8,925 1,080	1120010 338,555 307,070 28,275 9,025	Income (%) * 143 120 240 103 153		
of lives (gration (11) Total - Immigrant status and period of Immigrants (8) Non-Immigrants (8) Immigrants (7) Before 1981 1981 to 1980	Income status. 2 397,430 352,430 37,210 10,085 3,035	not applicable * 240 225 10 10 0	Low-Income status - applicable 397,398 352,400 37,198 10,090 3,035	In low Income 58,835 45,330 8,925 1,080 470	1150me 338,585 307,070 28,275 9,025 2,585	Income (%) * 143 120 240 103 152 254		
of innergration (11) Total - Immigration (11) Total - Immigration (2) Non-Immigration (2) Immigratis (2) Before 1981 1981 to 1980 1991 to 2000	Income status 2 397,430 352,430 37,210 10,098 3,035 4,890	not applicable * 240 225 10 10 0 0	Low-Income status - applicable 397,398 352,400 37,198 10,090 3,035 4,825	In low Income 58,835 48,330 8,925 1,080 470 470 1,240	1150me 238,585 207,070 28,275 9,025 2,585 2,585 3,650	Income (%) * 143 122 240 103 153 254 254 233		
of level gradion (11) Total - Immigrant status and period of Immigrants (8) Non-Immigrants (8) Immigrants (7) Before 1981 1981 to 1990 1991 to 2000 2001 to 2010	Income status. 2 397,430 352,430 37,210 10,098 3,035 4,890 9,780	not applicable * 240 225 10 10 0 0 0 0 0 0 0 0 0	Low-Income status - applicable 397,398 352,400 37,198 10,090 3,035 4,825 9,780	In low Income 55,635 45,330 8,925 1,050 470 1,240 2,325	1xcome 338,585 207,070 28,275 9,025 2,585 3,680 7,435	Income (%) * 143 125 243		
af levelgrætion (11) Total - Immigrætion (11) Total - Immigrætion (2) Non-Immigrætion (2) Immigrætis (2) Belore 1981 1981 to 1980 1991 to 2000 2001 to 2010 2001 to 2005	Income status. 2 397,430 352,430 37,210 10,098 3,035 4,890 9,780 3,780	not applicable * 240 225 10 10 10 0 0 0 0 0 0 0 0 0 0 0 0 0 0 0	Low-Income status - applicable 397,398 352,400 37,198 10,090 3,035 4,825 9,780 3,780	In low Income 55,535 45,530 8,925 1,050 470 1,240 2,325 735	1x20794 238,555 207,070 28,275 9,025 2,585 2,680 7,435 3,005	Income (%) * 143 122 240 103 153 254 233 254 233 204		





Data products

- Census Profile, 2016 Census
- Immigration and Ethnocultural Diversity Highlight Tables, 2016 Census
- Focus on Geography Series, 2016 Census
- <u>Data tables</u>, 2016 Census Immigration and ethnocultural diversity
- Data visualisation: Immigrant population by selected places of birth, admission category and period of immigration, Canada, provinces and territories, census metropolitan areas and areas outside of census metropolitan areas, 2016 Census





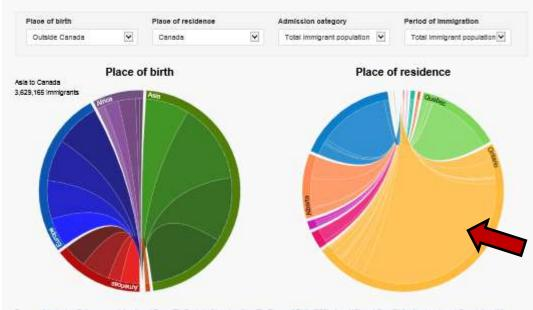
Home + Census Program + Data products, 2016 Census + Immigrant population by selected places of birth, admission category, and period of immigration

Immigrant population by selected places of birth, admission category and period of immigration, Canada, provinces and territories, census metropolitan areas and areas outside of census metropolitan areas, 2016 Census

Release date: October 27, 2017

These interactive charts show the distribution of the immigrant population by selected places of birth and by various geographic regions in Canada. Two charts are presented: one is for places of birth and the second, geographic areas. Belecting the outer ring of a region expands the number of regions with corresponding distributions in the place of residence chart. Belecting a place of residence shows the distribution from the places of birth.

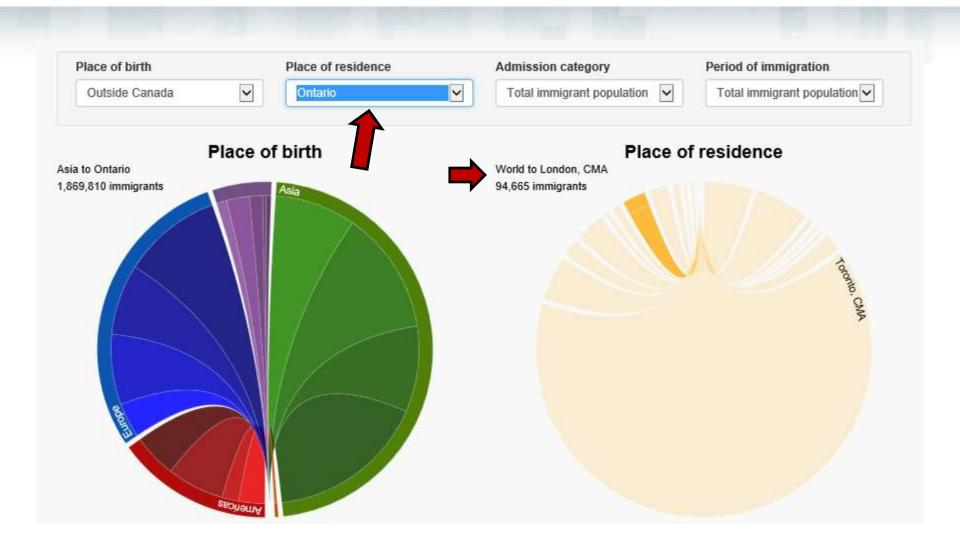




Source: Admission Category and Applicant Type (7), Period of Immigration (7), Place of Birth (272), Age (12) and Sex (3) for the Immigrant Population Who Landed Between 1980 and 2016, in Private Households of Canada, Provinces and Territories, Census Metropolitan Areas and Census Aggiomerations, 2016 Census

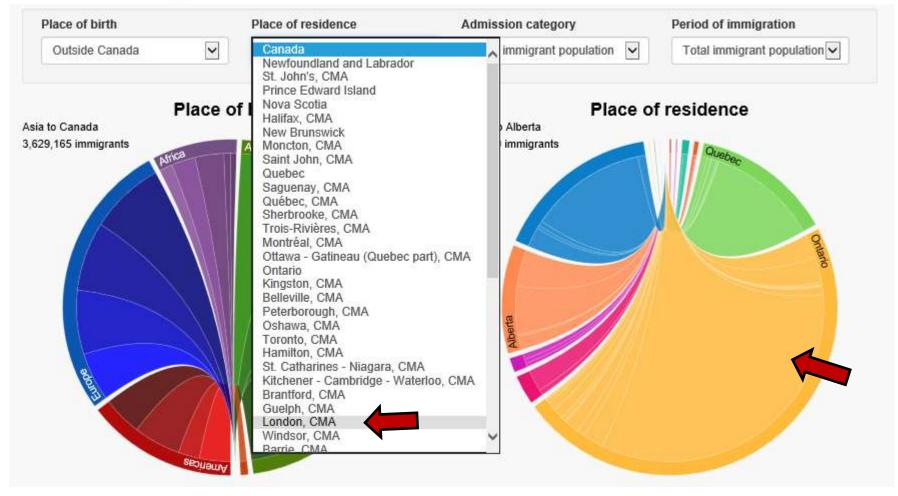


Canada



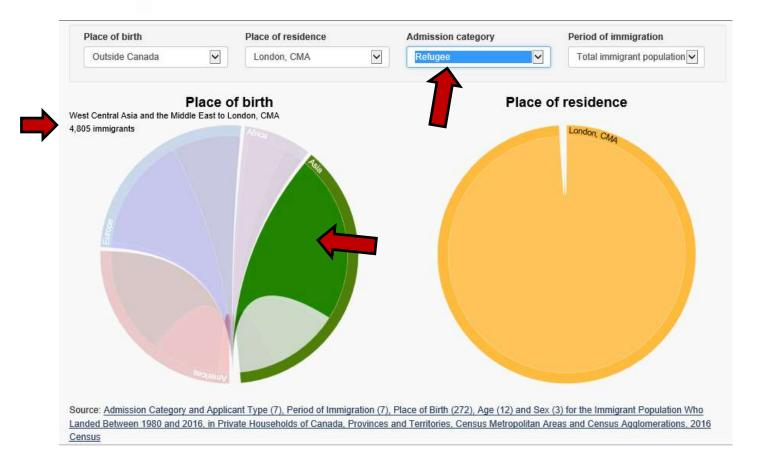


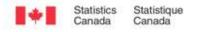















II Analytical products

- The Daily as reported on October 25, 2017
- · Census in Brief
 - Children with an immigrant background: Bridging cultures
 - · Ethnic and cultural origins of Canadians: Portrait of a rich heritage
 - Linguistic integration of immigrants and official language populations in Canada
- · Infographic
 - Immigrant population in Canada, 2016 Census of Population
 - Gateways to Immigration in Canada, 2016 Census of Population
- Video
 - 2016 Census: Welcome to Canada: 150 years of immigration





	atistique Inada		Search website	٩
Information for	Browse by subject	Browse by key resource	About StatCan	Cenada ca
<u>me</u> → The Daily		The Daily		٩
🖸 In the new	5	* Indicators	📕 Releases by :	subject
@ Special inter-	est	Release schedule	O Information	

Immigration and ethnocultural diversity: Key results from the 2016 Census









Video

2016 Census: Welcome to Canada: 150 years of immigration





Home

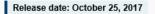
<u>Census Program</u>

<u>Analytical products, 2016 Census</u>

<u>Census in Brief:</u>

Children with an immigrant background:
Bridging cultures

Census in Brief Children with an immigrant background: Bridging cultures




More information

L PDF version

2016

Highlights

- In 2016, close to 2.2 million children under the age of 15, or 37.5% of the total population of children, had at least one foreign-born parent.
- · Children with an immigrant background could represent between 39% and 49% of the total population of children in 2036.
- Almost half of children with an immigrant background were from an Asian country of ancestry, while less than one-quarter were from a European country of ancestry or the United States.
- Close to 15% of children with an immigrant background lived in a household with at least three generations.
- More than one-third of children with an immigrant background spoke only an official language at home, compared with less than 10% of their parents.






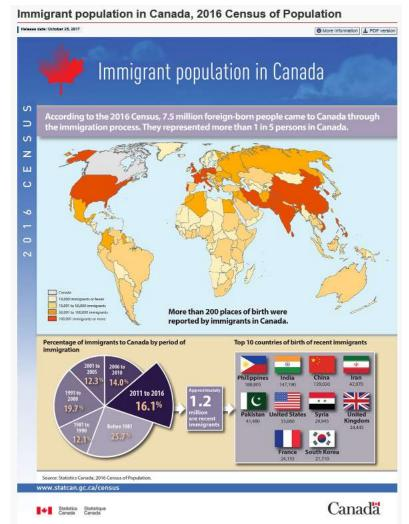
II Analytical products

- <u>The Daily</u> as reported on October 25, 2017
- · Census in Brief
 - Children with an immigrant background: Bridging cultures
 - · Ethnic and cultural origins of Canadians: Portrait of a rich heritage
 - Linguistic integration of immigrants and official language populations in Canada
- Infographic
- - Immigrant population in Canada, 2016 Census of Population
 - Gateways to Immigration in Canada, 2016 Census of Population
- Video

2016 Census: Welcome to Canada: 150 years of immigration







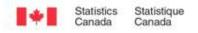




Data – Reference Materials

Reference material

- <u>2016 Census Dictionary: Immigration and ethnocultural diversity</u>
- Visible Minority and Population Group Reference Guide, Census of Population, 2016
- <u>Place of Birth, Generation Status, Citizenship and Immigration Reference Guide, Census of</u> <u>Population, 2016</u>
- <u>Ethnic Origin Reference Guide, Census of Population, 2016</u>
- <u>Release and Concepts Overview</u>, 2016 Census of Population: Immigration and ethnocultural diversity
- Guide to the Census of Population, 2016

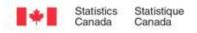


66



Data – Reference Materials

Statistics S Canada C	statistique Canada		Sea	rch website	٩
Information for 🗸	Browse by subject	Browse by key resource	About St	atCan	Canada ca
lome → Census Program → R	telerence materials + Dictionary, Ce	ensus of Population, 2016 + Immigration a	nd ethnocultural	I diversity index	¢
					- See
Dictionary, Census of F Immigration a		l diversity index			2016
Release date: May 3, 2017		II Tabk	s di Figures	Appendices	O More information
A B C D E	FGHIJK	LMNOPQRS	TUV	w x	ΥZ
Activities of daily living Admission category Age at immigration					
Applicant type					
В					
C Citizenship					
Service in the line					08/





Data – Reference Materials

Home → Census Program → Reference materials → Dictionary, Census of Population, 2016 → Citizenship



Definition

'Citizenship' refers to the country where the person has citizenship. A person may have more than one citizenship. A person may be stateless, that is, they may have no citizenship. Citizenship can be by birth or naturalization.

Statistical unit(s)

Person

Classification(s)

Canadian citizenship status Type of Canadian Citizenship Number of Citizenships Type of Citizenship Response Country of Citizenship 2016

Reported in

2016 (25% sample); 2011 12 (30% sample); 2006, 2001, 1996, 1991, 1986 and 1981 (20% sample). For availability prior to 1981, please refer to Appendix 2.0.





Data – Reference Materials

Reference material

<u>2016 Census Dictionary: Immigration and ethnocultural diversity</u>



- Place of Birth, Generation Status, Citizenship and Immigration Reference Guide, Census of Population, 2016
- <u>Ethnic Origin Reference Guide, Census of Population, 2016</u>
- <u>Release and Concepts Overview</u>, 2016 Census of Population: Immigration and ethnocultural <u>diversity</u>
- Guide to the Census of Population, 2016





Census Program

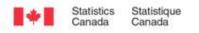
Key indicators: Canada

0	anada N.L. P.E.L. N.S. N.B. Que, Ont.	Man. Sask. Alla. B.C. Y.I. N.W.I.	bid.
Aboriginal population, 2016	2006 to 2016 Abonginal population change (%)	Average age of the Aboriginal population	Immigrants (%)
1,673,785	42.5	32.1	21.9
econd generation population (%)	Visible minority population (%)	Homeownership rate (%)	% of households spending 30% or more of income on shelter costs (shelter-cost-to-income-ratio)
17.7	22.3	67.8	24.1

Topics

The 2016 Census of Population Program offers a wide range of analysis, data, reference and geographical information according to topics (subjects) that paint a portrait of Canada and its population. To access topics from the previous Census, refer to 2011 Census topics.

Release dates, 2016 Census Furgeram February 8, 2017 Population and dwelling counts May 3, 2017 Age and sex, Type of dwelling August 2, 2017 Eamilies, households and marital status, Language September 13, 2017 Income October 25, 2017 Inmigration and ethnocultural diversity. Housing, Aborginal peoples Nevember 29, 2017 Education, Labour, Journey to work, Language of work, Mobility and migration



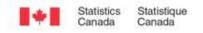


Statistics Statistique Canada Canada	Search website Q
Information for • Browse by subject Browse by key resource	About StatCan Canada.ca
Home → Census Program → Topics, 2016 Census → 2016 Census topic: Housing	
2016 Census topic: Housing	
Helesze dets: October 25, 2017	
The 2016 Census of Population Program offers a wide range of analysis, data, reference and geographical information according to topics (subjects) that paint a portrait of Canada and its population.	Key indicators
II Data products	Canada 🖌 Bubmit
<u>Census Profile, 2016 Census</u>	Homeownership rate (%)
Housing Highlight Tables, 2016 Census	67.8
Focus on Geography Series, 2016 Census	Source: 2016 Census of Population
Data tables, 2016 Census – Housing	
In Analytical products	More key indicators
<u>The Daily</u> as reported on October 25, 2017	
Infographic	Mara conque tonica
Condominiums in Canada, 2016 Census of Population	More census topics Refer to the 2016 Census Program release
Reference material	schedule for availability of the following
2016 Census Dictionary: Housing	topics.
 Housing Reference Guide, Census of Population, 2016 	Aboriginal peoples Age and sex
 Release and Concepts Overview, 2016 Census of Population: Housing 	Education
Guide to the Census of Population, 2016	 Families, households and marital status
@ Geography	Immigration and ethnocultural diversity
GeoSearch	Income Journey to work
	Labour Language of work











2016 Census Housing

Home → Census Program → Data Products, 2016 → Highlight Tables → Housing


Housing Highlight Tables, 2016 Census

The Housing Highlight Tables provide housing data from the Census of Population, for various geographic levels and census years.

Dwelling condition by housing tenure

Housing suitability by housing tenure

Number of persons per room by housing tenure



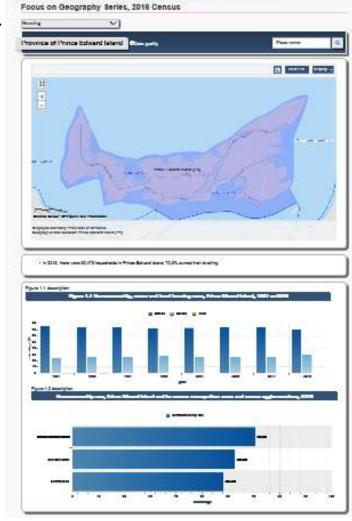


Statistics Statistique Canada Canada	Search websi	e Q
Information for Browse by subject Browse by key rea	ource About StatCan	Canada.ca
Home → Census Program → Topics, 2016 Census → 2016 Census topic: Housing		
2016 Census topic: Housing		
Release date: October 25, 2017		
The 2016 Census of Population Program offers a wide range of analysis, data, reference and geographical information according to topics (subjects) that paint a portrait of Canada and its pr	pulation. Key indicators	
II Data products	Canada	Submit
Census Profile, 2016 Census	Homeowner	ship rate (%)
Housing Highlight Tables, 2016 Census	67	.8
Focus on Geography Series, 2016 Census	Source: 2016 Cen	sus of Population
Data tables, 2016 Census – Housing		
	More key	Indicators
 <u>The Daily</u> as reported on October 25, 2017 		
Infographic Condominiums in Canada, 2016 Census of Population	More census	topics
Reference material	Refer to the 2016 Cent schedule for availability	
2016 Census Dictionary: Housing	topics.	
 Housing Reference Guide, Census of Population, 2016 	 <u>Aboriginal people</u> Age and sex 	5
 Release and Concepts Overview, 2016 Census of Population: Housing 	Education	
Guide to the Census of Population, 2016	 Families, househ status 	olds and marital
@ Geography		ethnocultural diversity
	 Income Journey to work 	
<u>GeoSearch</u>	Labour	
	 Language, Langu 	age of work





2016 Census Housing



Here + Caraca Property + Cale prototo, 2010 Caraca + Passa or Cooperity Datas + Perimetel Prima Bitcard Isteri



-- rai applicable

- Interrupting encounted index manyor or index solitors and
- r redanti
- P see all made

$g_{\rm accurrent}$

Salahim Carata 2017. Antonin Canyagéy Salar, 2010 Carata Salahim Carata Calabyta na 30-10000211001. Citana, Déarin Andylad gentada, 2010 Carata



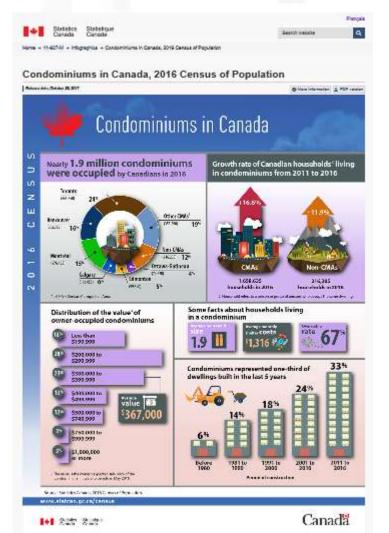








2016 Census Housing







Statistics Statistique Canada Canada	Search website	Q
Information for • Browse by subject Browse by key re	source About StatCan	Canada.ca
Home → Census Program → Topics, 2016 Census → 2016 Census topic: Housing		
016 Census topic: Housing		
Release data: October 25, 2017		
The 2016 Census of Population Program offers a wide range of analysis, data, reference and geographical information according to topics (subjects) that paint a portrait of Canada and its p	opulation. Key indicators	
II Data products	Canada	Submit
Census Profile, 2016 Census	Homeowners	
Housing Highlight Tables, 2016 Census Focus on Geography Series, 2016 Census	67.	-
Data tables, 2016 Census – Housing	8ource: 2016 Cens	us of Population
In Analytical products	► More key	indicators
 <u>The Daily</u> as reported on October 25, 2017 		
Infographic Condominiums in Canada, 2016 Census of Population	More census	topics
Reference material	Refer to the 2016 Census schedule for availability	
2016 Census Dictionary: Housing	topics.	
Housing Reference Guide, Census of Population, 2016	Ape and sex	
<u>Release and Concepts Overview, 2016 Census of Population: Housing</u> Guide to the Census of Population, 2016	 Education Families, househo 	ids and marital
General and General of Population, 2010	status	
Ø Geography	 Immigration and e Income 	nnocultural diversity
GeoSearch	 Journey to work 	
	 Labour Language, Langua 	ae of work





Home + Census Program + Geography + GeoSearch

GeoSearch

GeoSearch is an interactive mapping application that makes it easy to find geographic areas in Canada for which census data are available. To find a specific place of interest, users can click and zoom in on a map of Canada or they can search by place name or postal code. Links to data products, analytical products and maps that are available for the selected area are listed below the map.



Data products (379) Analytical products (53) Maps (54)

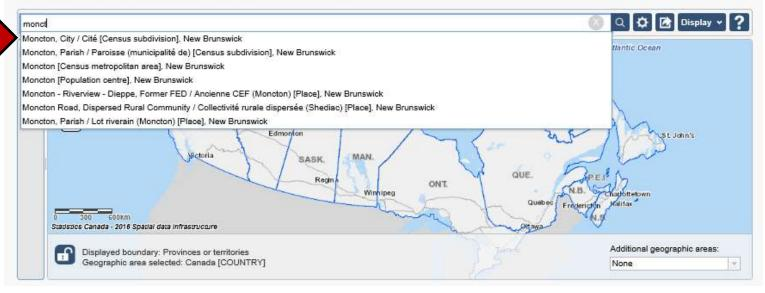


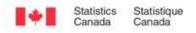


Home + Census Program + Geography + GeoSearch

GeoSearch

GeoSearch is an interactive mapping application that makes it easy to find geographic areas in Canada for which census data are available. To find a specific place of interest, users can click and zoom in on a map of Canada or they can search by place name or postal code. Links to data products, analytical products and maps that are available for the selected area are listed below the map.



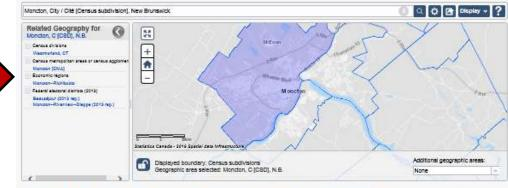




Home + Census Program + Geography + GeoSearch

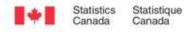
GeoSearch

GeoSearch is an interactive mapping application that makes it easy to find geographic areas in Canada for which census data are available. To find a specific place of interest, users can click and zoom in on a map of Canada or they can search by place name or postal code. Links to data products, analytical products and maps that are available for the selected area are listed below the map.



Results for Moncton, City / Cité [Census subdivision], New Brunswick – 2016 and 2011 censuses

Data products	(99) Analytical pr	roducts (3) Maps (3)						
show 10 - entries Filter results:								
Census 💡	Date	 Topic 	* Title (links will open in a new window)					
	AND THE REPORT OF THE PARTY OF	NOT RECEIVED.	AUX041010712104004544	CONTRACTOR AND				
2016	Feb 8, 2017	Profile	2016 Census Profile	heatured product				
2016 2011	Feb 8, 2017 Feb 8, 2012	Profile	2016 Census Profile 2011 Census Profile	Featured product				





Results for Moncton, City / Cité [Census subdivision], New Brunswick – 2016 and 2011 censuses

now 10 🗸	entries		Filter results:
Census 🖣	Date	 Topic 	 Title (links will open in a new window)
2016	Feb 8, 2017	Profile	2016 Census Profile Featured produc
2011	Feb 8, 2012	Profile	2011 Census Profile Featured produc
2011	May 8, 2012	Profile	2011 NHS Profile Featured produc
2016	Oct 25, 2017	Aboriginal peoples	Aboriginal identity population by age and sex
2016	Oct 25, 2017	Aboriginal peoples	Aboriginal Identity (9), Age (20), Registered or Treaty Indian Status (3) an Sex (3) for the Population In Private Households of Canada, Provinces an Territories, Census Divisions and Census Subdivisions, 2016 Census - 25% Sample Data
2016	Oct 25, 2017	Housing	Age of Primary Household Maintainer (9), Tenure (4), Structural Type of Dwelling (10) and Household Type Including Census Family Structure (9) for Private Households of Canada, Provinces and Territories, Census Divisions and Census Subdivisions, 2016 Census - 25% Sample Data
2016	Oct 25, 2017	Housing	Dwelling condition by housing tenure
2016	Oct 25, 2017	Housing	Housing Indicators (5), Tenure Including Presence of Mortgage Payments and Subsidized Housing (7), Age of Primary Household Maintainer (9), Household Type Including Census Family Structure (9) and Household Sta (8) for Owner and Tenant Households With Household Total Income Greater Than Zero in Non-farm, Non-reserve Private Dweilings of Canada Provinces and Territories, Census Divisions and Census Subdivisions, 2016 Census - 25% Sample Data
2016	Oct 25, 2017	Housing	Housing suitability by housing tenure
2016	Oct 25, 2017	Housing	Number of persons per room by housing tenure





Home + Census Program + Data Products, 2018 + Highlight Tables + Housing + Census subdivisions with 5,000-plus population

Housing Highlight Tables

Dwelling condition by housing tenure, 2016 counts, total - dwelling condition, Canada and census subdivisions (municipalities) with 5,000-plus population, 2016 Census – 100% Data

Data table	Download	Related data							
View			welling condition						
2016 00	unta	$\mathbf{\nabla}$	Total - Dwelling condit	non	Sub	mit			
							Housing	t annual	
Geographi	ic name		,	Type	Prov. / Terr.	Total	Owner	Rentar	Band housir
•					•	•	•		4
Canada						14,072,080	0.541.320	4,474,625	66,23
Mirabel				.v.	Que.	19,630	13,895	5,740	
Miramic	hi			<u>C</u>	N.B.	7,705	5,575	2,125	
Mission				DM	B.C.	13,500	10,440	3,065	
Mississa	auga			CY	Ont.	240,910	174,125	66,785	
Mississi	ppi Mills			T.	Ont.	5,290	4,390	900	
Monctor	1			<u>C</u>	N.B.	32,135	18,860	13,275	
Moncton			<u>P</u>	N.B.	3,880	3,600	275		
Mono			T.	Ont.	2,920	2,730	185		
Mont-Joli			. <u>v</u>	Que.	2,915	1,675	1,240		
Mont-La	urier			. <u>v</u>	Que.	6,370	4,015	2,355	
Mont-Ro	wel			v	Que.	7,370	4,950	2,420	





About the Statistical Information Service...

- The Statistical Information Service offers to data users a complete range of services. SIS assists data users:
 - With simple and free data requests, technical and methodological questions;
 - With complex requests requiring research, extraction or customization of data from multiple sources;
 - By producing customized reports, analyses and maps;
 - By offering standard and customized workshops for data users of all levels of expertise;
 - Through various outreach activities such as webinars, newsletters, presentations, information sessions and open houses.
- For any questions, contact us:
 - 1-800-263-1136
 - <u>STATCAN.infostats-infostats.STATCAN@canada.ca</u>